

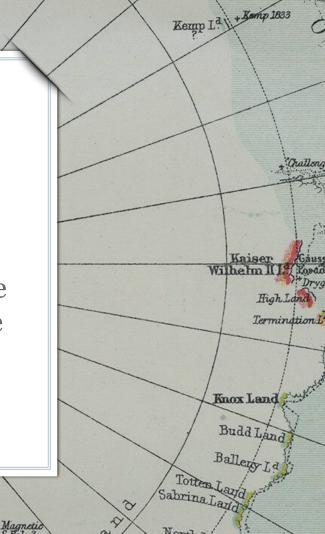
66

"I've always been fascinated by maps and cartography. A map tells you where you've been, where you are, and where you're going — in a sense it's three tenses in one."

Peter Greenaway

Victoria

C.Colbéd



INTRODUCTION

Harris I.de la Pros

I. da Prince Edenard

• The main aim of this lesson is basically to give cadets information on the basis of map reading. This is to help them in their orienteering practices/competition.

•What are maps?

Ort

PACI

Maps are graphic representation of the Earth's surface that are drawn to scale on a flat surface.

HISTORY

From the earliest days, exploration has been needed. Early travellers used natural features to find their way.By noting the position of stars, the sun & moon, man devised a method of finding out where he was.

Surroundings were sketched - early maps were often drawn on animal hide, stone or reed paper.

House I.de to Re-

I. da Prince Edvand

Ort

PACI

WHAT YOU WANT FROM A MAP

If you need to get from A to B it is important that you find the best route so that you can avoid rivers, motorways and other such obstacles.

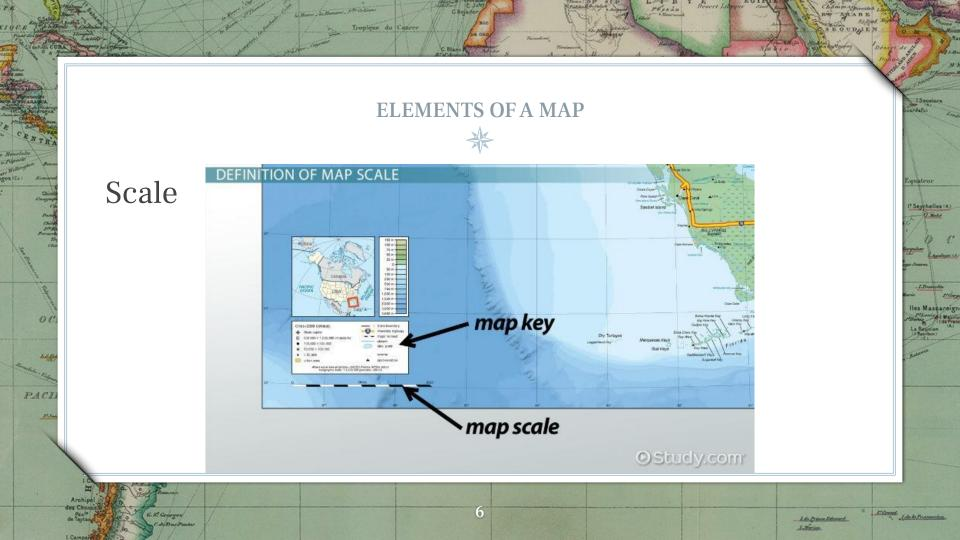
ิว

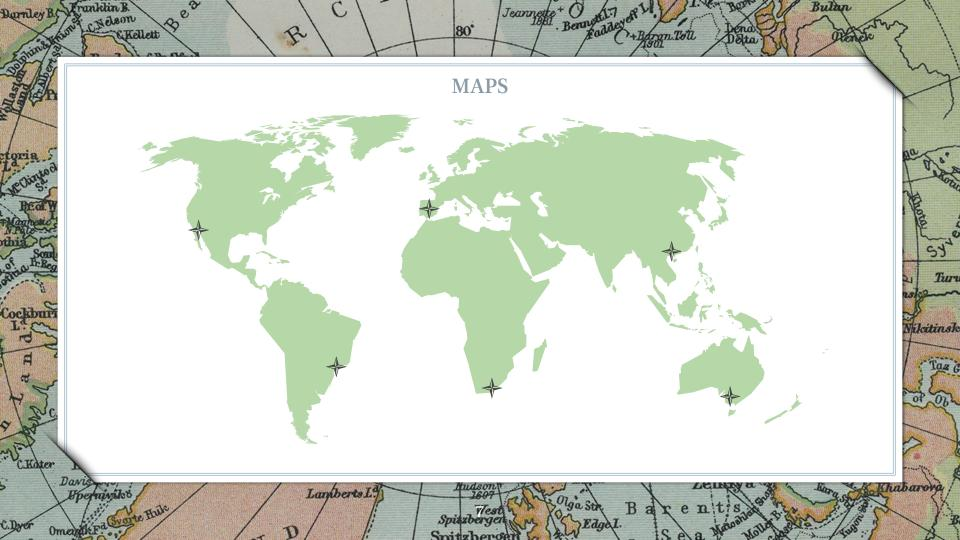
Harris I. de la Passa

I. da Prince Edward

Ort

PACI





SCHOOL MAP DIRECTIONS

DIRECTIONS Right - a la derecha Left- a la izquierda Straight - derecho Turn girar/la vuelta Lap - una vuelta Direct -dirigir Turn around Lead - llevar

Vocabulary



- > Stairs
- > Hallway
- > Door
- > Entrance
- > Exit

C.St. Carlo Coris Guris S. Esto

- > Classroom
- > Court
- > Gym
- > Bathroom

- > Bleachers
- > Garden
- > Bench
- > Patio
- > Office
- Parking lot
- > Teacher lounge
- > Main floor

- > Wall
- > fence
- Basketball post

Mabala

Ponthiervill E N T

Elipa Obeng

Types of Environment

Physical environment

- Land masses
- and oceans
- Major landforms
- Major drainage systems
- Components of climate
- Global vegetation patterns

Human environment

- > Agricultural patterns
- > Industrial patterns
- > Settlement patterns
- Communication patterns

Types of Environment

Natural Features

- > Rivers
- > Valleys
- > Woods

OCEAN

> Mountains

Man-made features would include:

- > Roads
- > Canals
- > Hills
- > Marshes
- ≻ Railways
- > Streams
- > Towns
- > Villages
- Power lines

Elements Of A Map

> Title



> Legend

> Grid Lines

> North arrows





80

Jeannete + O di 7 of

+Baron Toll

LCL

n

B

Bulan

Tur

Nikitinsk

Khabaro

Damley B. Franklin B.

Cockbur

A

C.Kater

C. Dyer

Davis

OmenakF

Bperningle's

gite Huls

CNelson

Kellett

3

0

C

Lamberts L.

D

R

THANKS!

Any questions? Joseph Kazancioglu

> 1928 Spitzberge

Snitzheroe